

British Columbia Geological Survey Geological Fieldwork 1990

LOW-TEMPERATURE THERMAL HISTORY OF THE COAST PLUTONIC COMPLEX AND INTERMONTANE BELT, NORTHWEST BRITISH COLUMBIA (104M, N)

By Raymond A. Donelick and John R. Dickie Dalhousie University

KEYWORDS: Geothermometry, Tagish Lake, fission-track age, apatite, zircon, Cache Creek Terrane, Whitehorse trough, Coast plutonic complex, Llewellyn fault.

INTRODUCTION

Fieldwork completed in 1990 focused on Laberge Group sediments along the shores of southern Tagish Lake, northwestern British Columbia (Figure 1-14-1). The objective of this study is to determine the low-temperature thermal evolution of this part of the Intermontane Belt, using apatite fission-track techniques and, if possible, place constraints on the timing of mineralization at the Engineer gold deposit. Sample analyses are currently underway, with new results forthcoming. The remainder of this paper focuses on previously unpublished fission-track data for northwestern

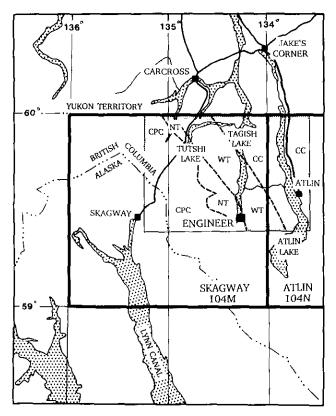


Figure 1-14-1. Location map of the study area (small box with dotted outline). CC = Cache Creek Terrane; WT = Whitehorse trough; NT = Nisling Terrane; CPC = Coast plutonic complex.

Geological Fieldwork 1990, Paper 1991-1

British Columbia, reported and discussed in two graduate theses by the first author (Donelick, 1986; 1988; *see* also Donelick and Miller, 1986). These data constrain the regional low-temperature cooling pattern of the Coast plutonic complex and Intermontane Belt in the vicinity of Tagish Lake.

GENERAL GEOLOGY

The studied area is situated in the Cordillera of northwestern British Columbia between Atlin and the Alaska Panhandle (Figure 1-14-1; NTS 1:250 000 maps 104M and 104N). Geological mapping of this area was conducted by Christie (1957), Aitken (1959), Bultman (1979), Mihalynuk and Rouse (1988a, b), Mihalynuk et al. (1989a, b), Mihalynuk and Mountjoy (1990), and Mihalynuk et al. (1990). From east to west, the area crosses parts of (a) the Cache Creek Terrane, (b) the Whitehorse trough, (c) the Nisling Terrane, and (d) the Coast plutonic complex. The Cache Creek Terrane is composed of upper Paleozoic rocks of oceanic affinity and is inferred to have been metamorphosed no later than pre-Late Triassic time (Aitken, 1959; Eisbacher, 1974; Monger, 1977; Bultman, 1979). The Whitehorse trough is composed primarily of the Lower Jurassic Laberge Group fore-arc sequence which was folded and thrusted by Early Cretaceous time (e.g. Bultman, 1979: Dickie, 1989). The Nisling Terrane is composed of metamorphosed Proterozoic to Paleozoic volcanic arc and continental margin rocks (Mihalynuk and Mountjoy, 1990; Currie, 1990). Numerous Mesozoic to Cenozoic granitoid intrusions of the Coast plutonic complex form the western part of the study area and are present in all of the eastern assemblages.

LOW-TEMPERATURE HISTORY OF NORTHWESTERN BRITISH COLUMBIA

No previous work is published concerning the lowtemperature thermal history of northwestern British Columbia, however, relevant studies are reported for the southerm part of the Coast plutonic complex (Harrison *et al.*, 1979; Parrish, 1982; 1983) and the Omineca crystalline belt (Parrish *et al.*, 1988; Sevigney *et al.*, 1990). These studies primarily document large-scale cooling of much of the Cordillera following latest Cretaceous to Eocene compressive orogeny. Of greatest significance to the present study is the 30-kilometre-wide belt of Late Cretaceous to Middle Eocene epizonal calcalkaline plutons situated along the International Boundary between Atlin, British Columbia

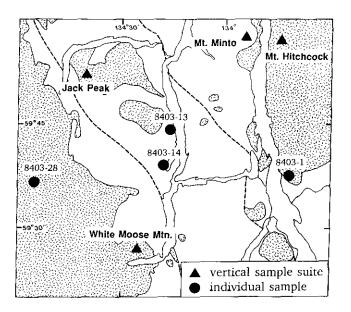


Figure 1-14-2. Sample location map. The patterned areas correspond to major granitoid intrusive bodies that were preferentially sampled; dashed lines indicate approximate terrane boundaries from Figure 1-14-1.

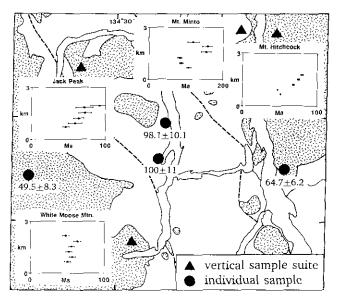


Figure 1-14-3. Summary of apatite fission-track ages (after Donelick, 1986). Errors given as one standard deviation.

and Juneau, Alaska (*e.g.* Bultman, 1979; Gehrels *et al.*, 1984: Brew, 1988), and several isolated plutons of the same age that intrude the Cache Creek Terrane to the east (Atlin Mountain, Birch Mountain; Aitken, 1959; Bultman, 1979). It is expected that the thermal histories recorded by these intrusions and adjacent country rock will reflect postintrusive cooling, no older than the age of the respective intrusive events.

Twenty-seven samples were collected from throughout the study area for fission-track analysis; sample locations

TABLE 1-14-1 SAMPLE LOCATIONS

Rock Sample type		Elevation above m.s.l. (km)	Longitude	Latitude		
		Cache Creel	Terrane			
Como La	ke					
8403-1	intrusive	0.92	133°40′ 0″	59°36'40'		
Mount H	itchcock					
8403-2	intrusive	0.67	133°48'10"	59°55′20″		
8403-3	intrusive	0.92	133°47'20"	59°55'10"		
8403-4	intrusive	1.22	133°46'20"	59°55′40″		
8403-5	intrusive	1.53	133°46′0″	59°56′0″		
8403-6	intrusive	1.80	133°45′ 0″	59°56'20"		
Mount M	into					
8403-7	intrusive	0.67	133°50′50″	59°56'20"		
8403-8	intrusive	0.92	133°51' 0"	59°56'50"		
8403-9	intrusive	1.22	133°51′50″	59°56′50″		
8403-10	volcanic	1.53	133°52′50″	59°56'20"		
8403-11	volcanic	1.84	133°53′50″	59°56′40″		
8403-12	volcanic	2.11	133°53′50″	59°57′0″		
		Whitehorse	Trough			
Tagish La	ike		5			
8403-13	sedimentary	0.92	134°16′20″	59°45′20″		
8403-14	sedimentary		134°17′40″	59°37′30′		
Jack Peal	k					
8403-21	intrusive	0.71	134°44′10″	59°55′30″		
8403-22	intrusive	0.92	134°44′30″	59°55'10"		
8403-23	intrusive	1.22	134°44′ 0″	59°54′50″		
8403-24	intrusive	1.53	134°43'10"	59°54'40"		
8403-25	intrusive	1.84	134°42'20"	59°54′40″		
8403-26	intrusive	1.94	134°42'10"	59°52′50″		
		Coast Plutoni	c Complex			
White Mo	oose Mountai		•			
8403-15	intrusive	0.66	134°27′40″	59°25′ 0′		
8503-16	intrusive	0.92	134°27′50″	59°25′20″		
8403-17	intrusive	1.22	134°27'10"	59°25′30″		
8403-18	intrusive	1.53	134°27′10″	59°25'50"		
8403-19	intrusive	1.84	134°26'50″	59°26' 0'		
8403-20	intrusive	2.17	134°26′50″	59°26'30"		
White Pa	SS					
8403-28	intrusive	0.92	135° 7'10"	59°39'50"		

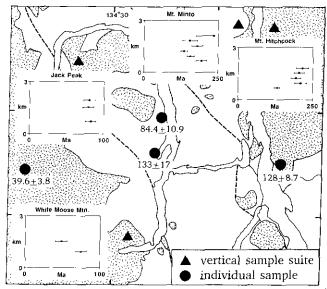


Figure 1-14-4. Summary of zircon fission-track ages (after Donelick, 1988). Errors given as one standard deviation.

British Columbia Geological Survey Branch

TABLE 1-14-2 SUMMARY OF APATITE FISSION-TRACK ANALYSES

Sample	ρ	N	ρ_i^{a}	N	ρ^a_d	N	Grains	Chi ²	Test ^b	Fission Track Age ^c (Ma)	Track Lengths ^d	Mean Track Length (µm)	Std. Dev, (µm)
						Cach	e Creek To	errane					
Como La													
8403-1	0.660	145	2.45	539	1.36	6520	15	7.48	PASS	64.7 ± 6.2	301	13.24 ± 0.10	1.70
Mount H	itchcock												
8403-2	0.674	220	4.03	1316	1.70	10719	15	32.9	FAIL	51.2 ± 6.6	301	13.02 ± 0.10	1.65
8403-3	0.674	169	4.17	1044	1.63	11025	15	16.5	PASS	47.0 ± 4.0	306	13.48 ± 0.11	1.90
8403-4	2.75	339	12.3	1516	1.71	10719	15	12.8	PASS	68.0 ± 4.3	306	13.24 ± 0.09	1.49
8403-5	2.33	287	9.39	1157	1.72	10719	15	4.30	PASS	75.7 ± 5.2	313	13.24 ± 0.09	1.56
8403-6	2.69	332	9.83	1211	1.65	11025	15	9,46	PASS	79.9 ± 5.2	310	12.93 ± 0.11	1.88
Mount M	linto												
8403-7	4.17	548	11.3	1486	1.66	11025	15	15.1	PASS	108 ± 5.8	311	12.73±0.11	2.01
8403-8	2.50	441	6.92	1222	1.38	6520	15	11.3	PASS	88.0 ± 5.2	n.m.		
8403-9	1.57	328	5.51	1154	1.67	11025	15	17.1	PASS	83.8 ± 5.5	n,m.		
8403-10	4.87	220	9.87	446	1.77	10719	15	17.4	PASS	154 ± 13	n.m.		
8403-11	0.900	194	1.69	365	1.69	11025	16	18.9	PASS	158 ± 14	n.m.		
8403-12	0.634	86	1.59	216	1.70	11025	15	22.6	PASS	119 .+15	n.m.		
						Whi	tehorse Tr	ough					
Tagish La	ake					*****	tenorae II	ougn					
8403-13	0.480	131	1.48	403	1.72	11025	15	19.6	PASS	98.1 + 10.1	n.m.		
8403-14	0.346	106	0.850	260	1.39	6520	15	13.3	PASS	100 ±11	n.m.		
Jack Peal	ŀ												
8403-21	0.752	142	4.75	897	1.66	11025	15	7.90	PASS	46.7 ± 4.3	n.m.		
8403-22	0.564	51	2,31	209	1.36	6520	10	7.97	PASS	59.1 ± 9.3	110	13.88+0.19	1.99
8403-23	0.730	117	3,38	541	1.68	11025	15	11.6	PASS	64.4±6.7	n.m.	1,000 0.19	1.77
8403-24	0.571	88	2.49	382	1.78	10719	15	7.20	PASS	72.6 ± 8.7	n.m.		
8403-25	0.905	119	4,15	546	1.70	10719	13	27.5	FAIL	71.6 ± 11.5	n.m.		
8403-26	0.771	76	2,50	246	1.69	11025	15	13.0	PASS	92.4 + 12.3	n.m.		
							Plutonic C						
White Ma	oose Mour	itain				Coast	riatoine C	omprex					
8403-15	0.884	198	5.06	1132	1.63	11025	15	16.4	PASS	50.8 ± 4.0	n.m.		
8403-16	1.31	244	5.66	1058	1.40	6520	15	14.4	PASS	57.2 ± 4.2	306	13.79±:0.09	1.55
8403-17	0.798	195	4.44	1085	1.64	11025	15	15.8	PASS	52.4 ± 4.2	n.m.		11.7.7
8403-18	1.16	233	6.11	1230	1.65	11025	15	4.99	PASS	52.4 ± 4.1	n.m.		
8403-19	0.703	215	3.39	1037	1.73	10719	15	17.9	PASS	63.7 ± 4.9	n.m.		
8403-20	0.632	131	4.09	848	1.76	10719	15	11.1	PASS	48.3 ± 4.6	n.m.		
White Pa										=			
8403-28	ss 0.273	41	1.64	246	1.63	11025	22	16.0	PASS	49.5 ± 8.3	n.m.		
	0.273		1.0%	<u>∠</u> +0	1.0.3			10.0	1493	→7.0 20.3			

^a in units of 10⁶ tracks/cm²

^b pass or fail at the 95% confidence level for Chi² calculated using the method of Galbraith (1981)

2eta calibration factor 357.0±6.3 relative to neutron dosimeter glass standard SRM-612; ages determined using the criteria of Green (1981); error given as 1 standard deviation

d confined horizontal fission tracks as recommended by Laslett *et al.* (1982); n.m. \approx not measured

are shown in Figure 1-14-2 and listed in Table 1-14-1. The samples represent: (a) vertical suites from four mountains collected over their accessible elevation ranges and (b) four additional samples collected from selected sites interspersed among the vertical suites. Apatite fission-track ages were measured for all 27 samples (Table 1-14-2 and Figure 1-14-3); etchable fission-track length distributions in apatite for nine samples (Table 1-14-2); and zircon fission-track ages for twenty samples (Table 1-14-3 and Figure 1-14-4). Full details regarding the mineral separation techniques, sample preparation procedures and analytical methods employed for the fission-track analyses are presented in Donelick (1986; 1988). In this paper, each apatite fissiontrack age is interpreted as the time when its sample cooled through the 100°C crustal isotherm. This interpretation is appropriate due to the limited degree of fission-track annealing present in the apatites as evidenced by the relatively long, mean etchable track lengths (e.g. Naeser and Forbes, 1976; Green *et al.*, 1986). Furthermore, we interpret each zircon fission-track age as a minimum age of formation of the igneous rock samples (either intrusive or volcanic), as each age probably reflects the time when its rock cooled through the 200°C crustal isotherm (*e.g.* Harrison *et al.*, 1979). It is convenient to consider separately, the data obtained for the Cache Creek Terrane, the Whitehorse trough, and the Coast plutonic complex.

CACHE CREEK TERRANE

Figure 1-14-3 shows all apatite fission-track ages measured in this study, including plots of apatite fission-track age versus sample elevation for Mount Hitchcock, on the eastern shore of Atlin Lake, and Mount Minto, 5 kilometres from Mount Hitchcock on the western shore. It is apparent

TARLE 1.14.3 SUMMARY OF ZIRCON FISSION-TRACK ANALYSES

Sample	ρ^a_s	N	ρ^a_i	N	ρ_d^*	Ň	Grains	Chi ²	Test ^b	Fission Track Ages (Ma)
				(Cache Creek	Terrane		· · · · · · · · · · · · · · · · · · ·		
Como Lake										
8403-1	35.2	650	25.6	474	1.46	15879	7	9.78	PASS	128 ± 8.7
Mount Hitche	cock									
8403-2	24.4	501	17.4	358	1.48	15879	8	7.60	PASS	132 ± 10
8403-3	22.7	467	10.2	210	1.49	15879	10	6.72	PASS	210 ± 19
8403-4	26.6	546	13.2	271	1.52	15879	10	9.78	PASS	194 ± 16
8403-5	22.3	549	10.6	261	1.53	15879	10	12.2	PASS	204 ± 17
8403-6	25.8	424	11.7	192	1.53	15879	8	10.5	PASS	215 ± 20
Mount Minto										
8403-7	24.6	405	[1.9	195	1.46	15879	8	10.3	PASS	193 ± 18
8403 8	24.0 29.7	549	17.6	325	1.40	15879	8	11.1	PASS	193 ± 18 158 ± 12
8403-9	29.7	410	19.8	284	1.48	15879	7	10.1	PASS	136 ± 12 136 ± 11
8403-10	34.3	282	18.3	150	1.51	15879	2	0.29	PASS	130 ± 11 180 ± 19
8403-11	30.5	438	17.1	246	1.52	15879	5	14.4	FAIL	155 ± 25
8403-12	28.2	-138	11.2	240	1.47	15879	2	3.11	PASS	235 ± 58
0-12	20.2	56	11.4	23	1.47	15079	-	5.11	1433	2552.50
70					Whitehorse	Trough				
Tagish Lake	11.4	110	110	124	1.40	15070	4	0.25	DACC	P4 4 + 10 0
8403-13	11.6	119	13.0	134	1.48	15879 15879	4	0.35	PASS	84.4 ± 10.9
8403-14	15.0	154	10.7	110	1,49	12014	4	0.49	PASS	133±17
Jack Peak										
8403-21	22.6	278	26.9	331	1.53	15879	6	1.60	PASS	82.5 ± 7.2
8403-22										n.m.
8403-23										n.m,
8403-24	23.4	240	28.1	289	1.48	15879	4	1.29	PASS	79.0 ± 7.3
8403-25										n.m.
8403-26	20.7	213	25.2	259	1.52	15879	4	0.90	PASS	80.1 ± 7.8
				Ca	ast Plutonic	Complex				
White Moose	Mountain									
8403-15										n.m.
8403-16	8.15	201	10.6	261	1.52	15879	6	2.72	PASS	75.0 ± 7.4
8403-17										n.m.
8403-18	15.3	63	29.9	123	1.48	15879	2	1.98	PASS	48.6 ± 7.7
8403-19										n. m.
8403-20										n.m.
White Pass										
8403-28	13.8	170	33.0	407	1.48	15879	6	4.77	PASS	39.6 ± 3.8

a in units of 106 tracks/cm2

 ^b pass or fail at the 95% confidence level for Chi² calculated using the method of Galbraith (1981)
^c zeta calibration factor 129.0±3.8 relative to neutron dosimeter glass standard CN-1; ages determined using the criteria of Green (1981); error given as 1 standard deviation; n.m. = not measured

from these data that opposite sides of northern Atlin Lake experienced markedly different Mesozoic to Cenozoic cooling histories. Apatite fission-track ages for Mount Hitchcock range from 47.0±4.0 Ma to 79.9±5.2 Ma (one standard deviation). Mount Minto, however, exhibits significantly older apatite fission-track ages, ranging from 83.8 ± 5.5 Ma to 158 ± 14 Ma. The Mount Hitchcock samples and the three lowest elevation samples from Mount Minto (samples 8403-7, 8, 9) are from the Black Mountain body, as mapped by Aitken (1959). The zircon fission-track ages for these samples range from 132 ± 10 Ma to 215 ± 20 Ma (Figure 1-14-4), indicating this intrusion is no younger than Triassic. The volcanic rocks that cap Mount Minto (samples 8403-10, 11, 12) exhibit zircon fission-track ages that range from 155 ± 25 Ma to 235 ± 58 Ma (Figure 1-14-4) indicating that these rocks are at least Mesozoic in age.

Whitehorse Trough

Figure 1-14-3 also contains a plot of apatite fission-track age versus sample elevation for Jack Peak, an intrusion into Whitehorse trough stata for which Bultman (1979) reports a K-Ar biotite age of 90 ± 3.0 Ma. The fission-track ages range from 46.7 \pm 4.3 Ma to 92.4 \pm 12.3 Ma, similar to those observed for Mount Hitchcock in the Cache Creek Terrane. In contrast, two Lower Jurassic Laberge Group samples from the western shore of Tagish Lake (samples 8403-13 and 14; Figure 1-14-2) yield apatite fission-track ages of 98.1 \pm 10.1 Ma and 100 \pm 11 Ma respectively (Figure 1-14-3), significantly older than those for Jack Peak. The zircon fission-track ages for the Jack Peak samples range from 79.0±7.3 Ma to 82.5±7.2 Ma (Figure 1-14-4). The Laberge Group samples yield zircon fission-track ages of 84.4 ± 10.9 Ma and 133 ± 17 Ma respectively (Figure

British Columbia Geological Survey Branch

1-14-4), significantly younger than their depositional ages indicating that these rocks experienced postdepositional temperatures in excess of approximately 200°C.

COAST PLUTONIC COMPLEX

The apatite fission-track age versus sample elevation plot for White Moose Mountain is included in Figure 1-14-3. The ages range from 48.3 ± 4.6 Ma to 63.7 ± 4.9 Ma, representing the youngest age range of the vertical suites analyzed. The zircon fission-track ages for these samples range from 39.6 ± 3.8 Ma to 75.0 ± 7.4 Ma (Figure 1-14-4).

DISCUSSION

The results summarized above, in particular the apatite fission-track ages, indicate that the Whitehorse trough in the vicinity of Tagish Lake, and part of the Cache Creek Terrane near Mount Minto, experienced a different cooling history relative to surrounding areas. The differential cooling, evidenced by the zone of 100 Ma fission-track ages at low elevations along Tagish Lake and at Mount Minto (at or below 920 metres above m.s.l.; Table 1-14-1), most likely resulted from differential vertical motion in the region between approximately 100 Ma and 50 Ma. It appears that an as yet unrecognized structure beneath the northern part of Atlin Lake forms the eastern boundary of this zone of 100 Ma apatite-cooling ages. The western boundary may be the Llewellyn fault, but this has yet to be proven. Mihalynuk and Hart (in press) document at least 100 kilometres of dextral motion on the Llewellyn fault zone - Tally Ho shear zone coincident with the boundary between Stikine Terrane to the east and Nisling Terrane to the west. Furthermore, these authors state that "thick accumulations of coarse clastic sedimentary rocks of the Lower Jurrasic Whitehorse trough overlie the Stikine Terrane, but are thin and discontinuously exposed west of the fault zone on the Nisling Terrane." Greater erosion on the west side of the Llewellyn fault zone between 100 Ma and 50 Ma would account for both the fission track data summarized here and the greater preservation of Whitehorse Trough strata on the east side.

Our current research in this region is aimed at delimiting the zone of 100 Ma apatite fission-track ages along southern Tagish Lake. If this zone includes the Engineer mine, it may be possible to determine the timing of mineralization at this historically important deposit. Preliminary fluid-inclusion data from the Engineer deposit indicate homogenization temperatures of approximately 185°C, sufficient to completely anneal fission tracks in apatite (M. Mihalynuk, personal communication, 1990). If the hydrothermal activity was localized near the Engineer deposit and occurred post-100 Ma, apatites from country rocks heated by these fluids will yield fission-track ages less than 100 Ma, indicating the timing of mineralization.

ACKNOWLEDGMENTS

Fieldwork in 1990 was supported by British Columbia Ministry of Energy, Mines and Petroleum Resources Grant RG90-23. The authors wish to thank Mitch Mihalynuk,

Geological Fieldwork 1990, Paper 1991-1

Keith Mountjoy, Jim Brook and Miriam Brook for their support and assistance in the field and Mai Nguyen for her excellent drafting assistance.

REFERENCES

- Aitken, J.D. (1959): Atlin Map-area, British Columbia; Geological Survey of Canada, Memoir 307, 83 pages.
- Brew, D.A. (1988): Latest Mesozoic and Cenozoic Igneous Rocks of Southeastern Alaska — a Synopsis; U.S. Geological Survey, Open-File Report 88-405, 29 pages.
- Bultman, T.R. (1979): Geology and Tectonic History of the Whitehorse Trough West of Atlin, British Columbia: unpublished Ph.D. thesis, Yale University, New Haven. Connecticut, 284 pages.
- Christie, R.L. (1957): Bennett, British Columbia; *Geological Survey of Canada*, Map 19-1957 with descriptive notes.
- Currie, L.D. (1990): Metamorphic Rocks in the Florence Range, Coast Mountains, Northwestern British Columbia; B.C. Ministry of Energy, Mines and Petroleum Resources, Geological Fieldwork 1989, Paper 1990-1, pages 197-203.
- Dickie, J.R. (1989): Sedimentary Response to Arc-Continent Transpressive Tectonics, Laberge Conglomerates (Jurassic), Whitehorse Trough, Yukon Territory; unpublished M.Sc. thesis, *Dalhousie University*. Halifax, Nova Scotia, 361 pages.
- Donelick, R.A. (1986): Mesozoic-Cenozoic Thermal Evolution of the Atlin Terrane, Whitehorse Trough, and Coast Plutonic Complex from Atlin, British Columbia to Haines, Alaska as Revealed by Fission Track Geothermometry Techniques; unpublished M.Sc. thesis. *Rensselaer Polytechnic Institute*, Troy, New York, 167 pages.
- Donelick, R.A. (1988): Etchable Fission Track Length Reduction in Apatite: Experimental Observations. Theory and Geological Applications; unpublished Ph.D. thesis, *Rensselaer Polytechnic Institute*, Troy. New York, 414 pages.
- Donelick, R.A. and Miller, D.S. (1986): Low-temperature Geothermometry of the Coast Plutonic Complex, Whitehorse Trough and Atlin Terrane from Atlin, B.C. to Haines, AK; *Geological Society of America*, Abstracts with Programs, Volume 18, page 102.
- Eisbacher, G.H. (1974): Evolution of Successor Basins in the Canadian Cordillera; Society of Economic Paleontologists and Mineralogists, Special Publication 19, pages 274-291.
- Galbraith, R.F. (1981): On Statistical Models for Fission Track Counts; *International Association of Mathematical Geology*, Journal, Volume 13, pages 471-478.

- Gehrels, G.E., Brew, D.A. and Saleeby, J.B. (1984): Progress Report on U/Pb (Zircon) Geochronologic Studies in the Coast Plutonic-Metamorphic Complex East of Juneau, Southeastern Alaska; *in* The United States Geological Survey in Alaska: Accomplishments during 1982; K.M. Reed and S. Bartsch-Winkler, Editors, U.S. Geological Survey, Circular 939, pages 100-102.
- Green, P.F. (1981): A New Look at Statistics in Fissiontrack Dating; *Nuclear Tracks*, Volume 5, pages 77-86.
- Green, P.F., Duddy, I.R., Gleadow, A.J.W., Laslett, G.M. and Tingate, P.R. (1986): Thermal Annealing of Fission Tracks in Apatite - A Qualitative Description; *Chemical Geology* (Isotope Geoscience Section), Volume 59, pages 237-253.
- Harrison, T.M., Armstrong, R.L., Naeser, C.W. and Harakal, J.E. (1979): Geochronology and Thermal History of the Coast Plutonic Complex, near Prince Rupert, British Columbia; *Canadian Journal of Earth Sciences*, Volume 16, pages 400-410.
- Laslett, G.M., Kendall, W.S., Gleadow, A.J.W. and Duddy, I.R. (1982): Bias in Measurement of Fission-track Length Distributions; *Nuclear Tracks*, Volume 6, pages 79-85.
- Mihalynuk, M.B., Currie, L.D. and Arksey, R.L. (1989a): Geology of the Tagish Lake Area (Fantail Lake and Warm Creek, 104M/9W and 10E); B.C. Ministry of Energy. Mines and Petroleum Resources, Geological Fieldwork 1988, Paper 1989-1, pages 293-310.
- Mihalynuk, M.B., Currie, L.D., Mountjoy, K. and Wallace, C. (1989b): Geology of the Fantail Lake (West) and Warm Creek (East) Map Area (NTS 104M/9W and 10E); B.C. Ministry of Energy, Mines and Petroleum Resources, Open File 1989-13.
- Mihalynuk, M.B. and Hart, C.J.R. (in press): Constraints on Timing, Styles and Amount of Offset on the Llewellyn Fault – Tally Ho Shear System; *Geology*.
- Mihalynuk, M.B. and Mountjoy, K.J. (1990): Geology of the Tagish Lake Area (104M/8, 9E); B.C. Ministry of Energy, Mines and Petroleum Resources, Geological Fieldwork 1989, Paper 1990-1, pages 181-196.

- Mihalynuk, M.B., Mountjoy, K.J., Currie, L.D., Lofthouse, D.L., and Winder, N. (1990): Geology and Geochemistry of the Edgar Lake and Fantail Lake Map Area NTS (104M/8, 9E); B.C. Ministry of Energy, Mines and Petroleum Resources, Open File 1990-4.
- Mihalynuk, M.G. and Rouse, J.N. (1988a): Preliminary Geology of the Tutshi Lake Area, Northwestern British Columbia (104M/15); B.C. Ministry of Energy, Mines and Petroleum Resources, Geological Fieldwork 1987, Paper 1988-1, pages 217-231.
- Mihalynuk, M.B. and Rouse, J.N. (1988b): Geology of the Tutshi Lake Area (104M/15); B.C. Ministry of Energy, Mines and Petroleum Resources, Open File 1988-5.
- Monger, J.H.W. (1977): Upper Paleozoic Rocks of the Western Canadian Cordillera and their bearing on Cordilleran Evolution; *Canadian Journal of Earth Sciences*, Volume 14, pages 1832-1859.
- Naeser, C.W. and Forbes. R.B. (1976): Variation of Fission Track Ages with Depth in Two Deep Drill Holes (abstract); *EOS*, Volume 57, page 363.
- Parrish, R.R. (1982): Cenozoic Thermal and Tectonic History of the Coast Mountains of British Columbia as Revealed by Fission Track and Geological Data and Quantitative Thermal Models: unpublished Ph.D. thesis, *The University of British Columbia*, 166 pages.
- Parrish, R.R. (1983): Cenozoic Thermal Evolution and Tectonics of the Coast Mountains of British Columbia – Fission Track Dating, Apparent Uplift Rates, and Patterns of Uplift; *Tectonics*, Volume 2, pages 601-631.
- Parrish, R.R., Carr, S.D. and Parkinson, D.L. (1988): Eocene Extensional Tectonics and Geochronology of the Southern Ominceca Belt, British Columbia and Washington; *Tectonics*, Volume 7, pages 181-212.
- Sevigney, J.H., Parrish, R.R., Donelick, R.A. and Ghent, E.D. (1990): Northern Monashee Mountains, Omineca Crystalline Belt, British Columbia: Timing of Metamorphism, Anatexis, and Tectonic Denudation; *Geology*, Volume 18, pages 103-106.