Geology and Mineral Deposits of the Skeena Arch, West-Central British Columbia: A Geoscience BC Digital Data Compilation Project¹

By Don MacIntyre²

KEYWORDS: digital data, GIS, Skeena arch, mineral deposits, geology

INTRODUCTION

The Skeena arch is a northeast-trending belt of uplifted Jurassic and older rocks that transects central British Columbia. This uplift is believed to have formed in the Middle Jurassic and resulted in separation of the Bowser and Nechako basins (Yorath, 1991). Rocks exposed along the Skeena arch represent a long-lived magmatic arc that has produced a diverse range of mineral deposits in a wide variety of geological settings. This area represents some of the most richly endowed terrain in BC and has been the site of mineral exploration for the past 125 years. Since 1985, the BC Geological Survey and the Geological Survey of Canada have been involved in regional mapping projects along the Skeena arch, first as part of the Whitesail and Smithers projects (e.g., MacIntyre et al., 1989) and more recently as part of the Interior Plateau (Diakow et al., 1997) and Nechako NATMAP (MacIntyre et al., 1996a, 1996b, 1997, 1998; MacIntyre 1998, 2001a, b; MacIntyre and Villeneuve, 2001) projects. This work has resulted in a much better understanding of the geological evolution of the arch, particularly during the metallogenically important Jurassic through Cretaceous time periods. Although there are gaps in the map coverage, a large part of the project area (80%) has now been mapped in detail. These data were originally compiled at 1:100 000 scale as part of the Mineral Potential Project (MacIntyre et al., 1994) and revised and updated as part of the Digital Geology of BC Project (Massey et al., 2003, 2003a). The Skeena arch Project will provide a means of bringing this and other digital datasets together as a series of standardized, digital geological maps with linked databases for structure, mineral occurrences, geochemistry, geophysics, geochronology and paleontology. A new series of 1:100 000-scale maps will be produced for the area and made available in digital and hardcopy format.

The aim and scope of this proposed two-year project is to promote new exploration along the Skeena arch by:

compiling all existing data relevant to mineral exploration along the arch and building a GIS data-

base, using Manifold 6.5 GIS software, for use by explorationists; various data formats will be produced in order to make the data as widely useable as possible; data will be made available on CD and possibly over the Internet in standard GIS format; and

 spatial analysis of the data and definition of exploration targets based on correlation of positive indicators, such as geochemical and geophysical anomalies and stratigraphic setting.

The project will generate the following deliverables over a two year period:

- Updated and standardized 1:100 000-scale geological, geochemical and geophysical compilation maps for the maps sheets covered by the project area (Fig. 1)
- A CD containing reports documenting the results of the project and new exploration targets, plus a complete suite of data files and maps in GIS format for use in Manifold 6.5 GIS and other popular GIS packages (ArcView[®], MapInfo[®], AutoCAD[®] Map, etc.); the CD will also contain 1:100 000-scale digital maps in PDF format portraying the geology, mineral occurrences, geochemistry and geophysics of the project area, and assessed exploration potential for key mineral deposit types
- Updated MINFILE (2005) occurrences, as required.

Projected release of final report, maps and database files is October 2006.

LOCATION OF THE PROJECT AREA

The area covered by the Skeena Arch Project is shown in Figure 1. The area includes all of the Hazelton (93M), Smithers (93L) and Whitesail (93E) maps sheets, and the south half of the McConnell Creek (94D), east half of the Terrace (103I) and southeast corner of the Nass River (103P) map sheets.

KEY DATASETS AND PRODUCTS

New geology and exploration-potential maps will be compiled and released as digital products for each of the map tiles shown in Figure 1. The digital files will include bedrock geology and exploration potential for specific mineral-deposit types, such as epithermal veins, Eskay Creek – type VMS, porphyry Cu and Mo, etc. Potential for hydrocarbons may also be included if sufficient data can be

¹ Geoscience BC contribution GBC007

² Consulting Geologist, D.G. MacIntyre & Associates Ltd., Victoria, BC

This publication is also available, free of charge, as colour digital files in Adobe Acrobat PDF format from the BC Ministry of Energy, Mines and Petroleum Resources internet website at http://www.em.gov.bc.ca/Mining/Geolsurv/Publications/catalog/ catfldwk.htm

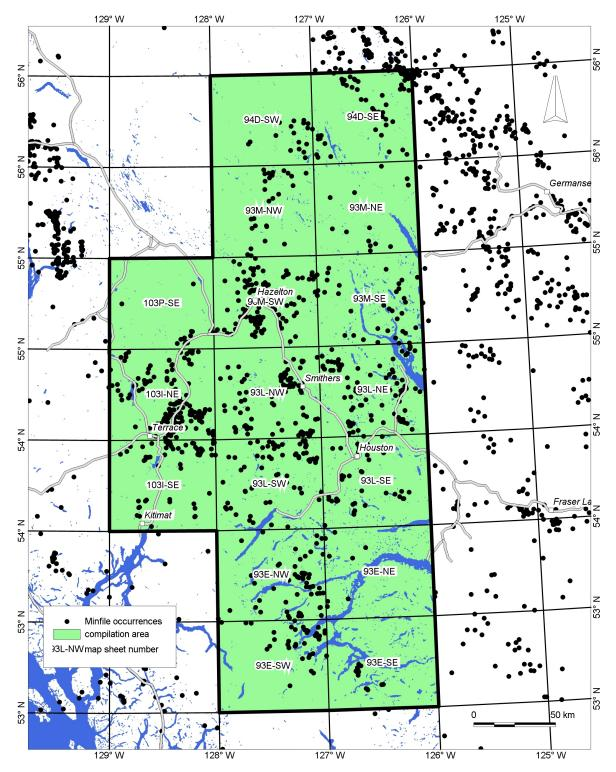


Figure 1. Skeena Arch Project area, showing map tiles to be compiled and location of MINFILE occurrences.

obtained. Digital compilation products will be derived from the datasets shown in Table 1. A key criterion for the project is that all datasets used to produce the derivative geology and exploration-potential maps and databases are available to the public for free. Unfortunately, this means that TRIM topographic data cannot be used in this project because of its high cost and distribution restrictions. However, digital elevation data are available for free from the Government of Canada GEOBASE website, and these will be used to generate contour maps and hillshade surfaces for the project area using the capabilities of the Manifold 6.5 GIS software. Manifold was chosen as the GIS platform for this project because of its exceptional functionality and low cost (currently selling for around \$300 Canadian). In addi-

Name	Description	Source
Geology	Bedrock geology polygons, faults and related databases	BCGS
Quaternary	Quaternary cover polygons	BCGS
Age Dates	Isotopic ages	BCGS
Minfile	Mineral occcurrence locations and related databases	BCGS
ARIS	Assessment report locations and descriptions	BCGS
RGS	Regional silt, water and till geochemistry sample locations and related databases	BCGS
Minpot	Mineral potential tracts, location of known resources and related databases	BCGS
Geophysics	Airborne geophysical surveys	GSC
DEM	Digital elevation model points (used to generate contours and hillshade relief maps)	GEOBASE
Rivers	Major rivers as lines and polygons	GEOGRATIS
Lakes	Major lake polygons	GEOGRATIS
Sea	Ocean polygons	GEOGRATIS
Roads	Road network	GEOGRATIS
FSR	Logging road network	BCMOF
Cities	Cities, towns and communities	GEOGRATIS
Ice Cover	Areas of ice cover	GEOGRATIS
Parks	Location of parks	BCMENV
Grid 250K	NTS map sheet grids for 1:250K and 1:50K maps	GEOGRATIS
Grid 20K	Map sheet grid for BC 1:20K TRIM maps	BCMENV

tion to the Manifold data format, however, all files will also be made available in ESRI shapefile, MapInfo[®] MIF and AutoDesk[®] DWG format. All file formats will be available in three projections: geographic, Universal Transverse Mercator and BC Albers. These projections will be based on the North American Datum 1983.

TECTONIC SETTING

The project area is within the Intermontane Belt, which at this latitude includes the volcanic-arc Stikine (Stikinia) Terrane and a small part of the oceanic Cache Creek Terrane. The Stikine Terrane comprises Carboniferous to Middle Jurassic island-arc volcanic and sedimentary rocks and related plutonic suites (Schiarizza and MacIntyre, 1999). The Stikine Terrane is believed to have evolved in the eastern Pacific of the northern hemisphere and moved northward to dock with ancestral North America sometime during the Middle Jurassic (Monger et al., 1972, 1996). The Stikine Terrane is well exposed along the Skeena arch. North of the Skeena arch, the Stikine Terrane is overlain by postaccretion Late Jurassic to Early Cretaceous marine and nonmarine sedimentary rocks of the Bowser Basin. The southern part of the Skeena arch is overlapped by Late Cretaceous and Eocene continental volcanic arc and related sedimentary rocks of the Ootsa Lake and Endako groups.

The project area spans the zone of westward-directed thrust faulting that marks the boundary between the Stikine and Cache Creek terranes (Struik *et al.*, 2001). This structural imbrication occurred prior to 165 Ma (Schiarizza and MacIntyre 1999), as indicated by isotopic ages for postkinematic plutons that cut both terranes. Folds and thrust faults related to this imbrication are offset by a complex pattern of high-angle faults. This pattern of faulting is not unique to the boundary between Stikine and Cache Creek terranes, as it is observed throughout the Smithers and Hazelton map sheets (Tipper and Richards 1976a, b;

Richards 1980, 1990). Most of these faults formed during Late Cretaceous to Eocene or younger block-faulting events (MacIntyre *et al.*, 1997, 1998). In most parts of the project area, rocks of the Stikine Terrane display broad open fold patterns. The occurrence of a penetrative cleavage and metamorphic grade higher than lower greenschist facies is rare.

GEOLOGY

The geology of the Skeena Arch Project area is based on a recent compilation completed by the BC Geological Survey (Massey *et al.*, 2003a, b). This information has been used to generate Figures 2–5. Figure 6 is a schematic crosssection, extending from the Skeena arch to the Bowser basin, that shows the relationships of major lithostratigraphic map units. Also shown are the stratigraphic positions of geochronological and paleontological age controls.

Most of the project area is underlain by the Stikine Terrane, which here includes the Carboniferous to Permian Asitka Group island-arc metavolcanic rocks and limestone; Middle to Late Triassic augite-phyric basalt, andesite and related island-arc marine sedimentary rocks of the Takla Group; and Early to Middle Jurassic andesitic volcanic, volcaniclastic and related marine sedimentary rocks of the Hazelton Group island-arc to continental-arc assemblage (Fig. 2; Thorkelson *et al.*, 1995; Richards 1980, 1990). The stratified rocks are cut by the granodiorite and quartz diorite of the Late Triassic to Early Jurassic Topley intrusive suite and the newly recognized Early to Middle Jurassic Spike Peak intrusive suite (MacIntyre *et al.*, 2001), which are probably comagmatic with the Takla and Hazelton volcanic-arc successions.

In the northwest corner of the project area, the Stikine Terrane is overlain by marine to nonmarine clastic sedimentary strata of the Late Jurassic Bowser Lake and Early Cretaceous Skeena groups (Fig. 3). These rocks were de-

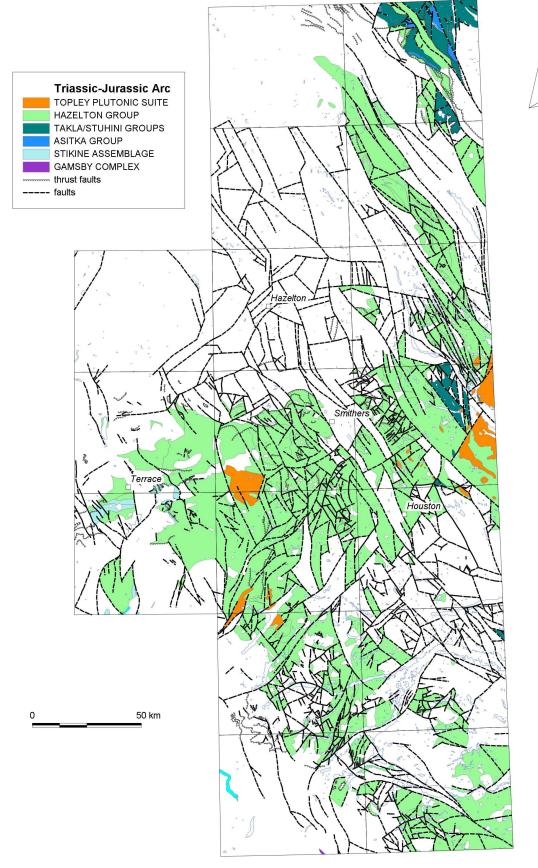


Figure 2. Distribution of Triassic and Jurassic volcanic and plutonic rocks of the Stikine Terrane.

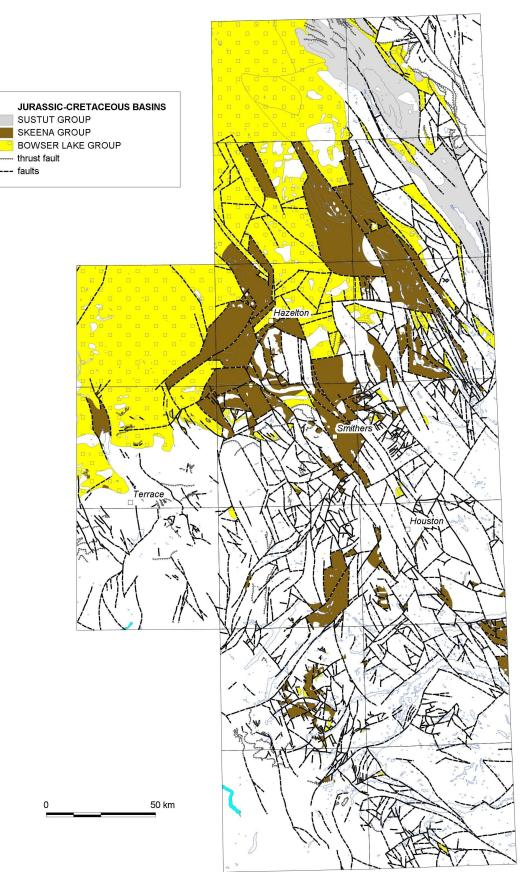


Figure 3. Distribution of Jurassic and Cretaceous sedimentary rocks of the Bowser and Skeena basins.

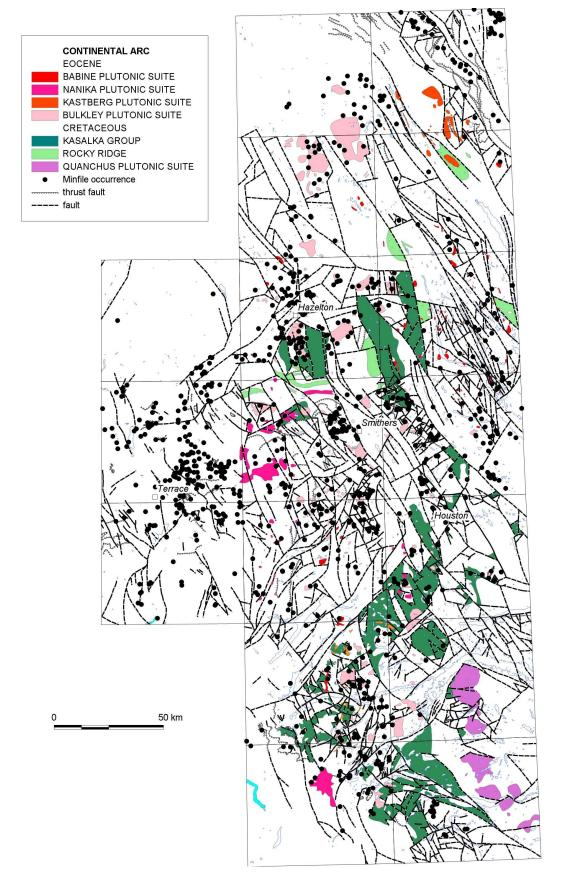


Figure 4. Distribution of Cretaceous and Tertiary volcanic-arc rocks and location of MINFILE occurrences.



Figure 5. Distribution of Tertiary volcanic cover.

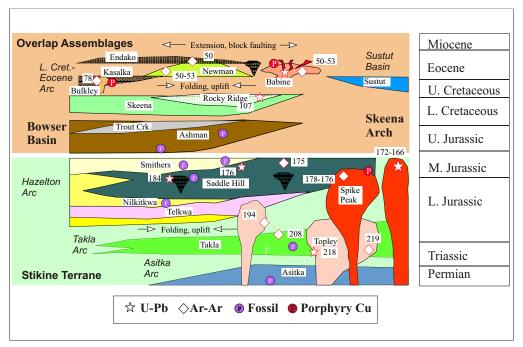


Figure 6. Schematic stratigraphic relationships, northern Skeena arch.

posited in a fluvial-deltaic to nearshore shelf environment along the southeastern margin of the Bowser Basin (Bassett, 1991; Bassett and Kleinspehn, 1996; Evenchick, 1999). A detailed discussion of these overlap assemblages is presented in MacIntyre (1998).

In the western half of the project area, Late Cretaceous to Early Eocene porphyritic andesite, basalt, rhyolite and related pyroclastic and volcaniclastic continental-arc rocks unconformably overlie both folded and uplifted rocks of the Stikine Terrane and Late Jurassic to Early Cretaceous sedimentary rocks of the Bowser Basin (Fig. 4). The younger volcanic rocks are preserved in grabens or as erosional remnants on ridge tops. The Late Cretaceous rocks include porphyritic andesite flows and lahars of the Kasalka Group and coeval granodiorite and quartz diorite plutons of the Bulkley plutonic suite (MacIntyre, 1985; Carter, 1981). In the vicinity of Babine Lake, the Stikine Terrane is unconformably overlain by porphyritic andesite flows of the Early Eocene Newman Formation and is cut by porphyritic granodiorite to quartz monzonite plutons of the Babine plutonic suite. In the southern part of the project area, small porphyritic quartz monzonite and related felsic intrusions constitute the Nanika plutonic suite. Important porphyry copper deposits are associated with the Bulkley, Babine and Nanika intrusive rocks (Carter, 1976, 1981; Carter et al., 1995; MacIntyre and Villeneuve, 2001).

In the east and southeast parts of the project area, the Stikine and Cache Creek terranes are unconformably overlain by Early Eocene basalt and rhyolite flows and related pyroclastic rocks of the Endako and Ootsa Lake Groups (Fig. 5; Grainger and Anderson, 1999; Grainger *et al.*, 2001) and Miocene basalt flows of the Chilcotin Group. These younger rocks have also been block faulted and tilted during an Eocene or younger extensional tectonic event.

MINERAL DEPOSITS

The Skeena Arch Project area is richly endowed with metallic mineral deposits, with over 800 occurrences listed in the BC Geological Survey's MINFILE database. The different deposit types that have been recognized in the area are listed in Table 2. Of these, the most important types are polymetallic veins (268), subvolcanic Cu-Ag-Au-(As-Sb) (153), porphyry Cu±Mo±Au (140), volcanic redbed Cu (86), porphyry Mo (66), intrusion-related Au pyrrhotite

TABLE 2. MINERAL DEPOSIT TYPES OCCURRING IN THE SKEENA ARCH PROJECT AREA

Profile	Name	Count
Code		
105	Polymetallic veins Ag-Pb-Zn Au	268
L01	Subvolcanic Cu-Ag-Au-(As-Sb)	153
L04	Porphyry Cu Mo Au	140
D03	Volcanic redbed Cu	86
L05	Porphyry Mo (low F- type)	66
102	Intrusion-related Au pyrrhotite veins	38
K01	Cu skarns	20
G06	Noranda-Kuroko massive sulphide Cu-Pb-Zn	7
E04	Sediment-hosted Cu	6
H05	Epithermal Au-Ag (low sulphidation)	6
101	Au-quartz veins	6
M01	Flood basalt - associated Ni-Cu	4
H04	Epithermal Au-Ag-Cu (high sulphidation)	3
106	Cu Ag quartz veins	3
I12	W veins	3
K03	Fe skarns	3
K04	Au skarns	3
E14	Sedimentary exhalative Zn-Pb-Ag	2
G04	Besshi massive sulphide Cu-Zn	2
J01	Polymetallic manto Ag-Pb-Zn	2
K02	Pb-Zn skarns	2
L02	Porphyry-related Au	2
L03	Alkalic porphyry Cu-Au	2
		827

veins (38) and Cu skarns (20). Most of these deposits are related to the Late Cretaceous Bulkley and Eocene Babine and Nanika plutonic suites. These intrusions are part of a long-lived magmatic arc that forms the core of the Skeena arch. A schematic diagram showing the evolution of Cretaceous and Tertiary volcanic centres is shown in Fig. 4. Redbed Cu occurrences are mostly associated with basaltic flows of the Takla and Hazelton Groups.

In recent years, potential for the discovery of Eskay Creek – type volcanogenic massive sulphide deposits has been recognized. The most prospective targets are Middle Jurassic submarine volcanic rocks of the Hazelton Group (Massey, 1999; Massey *et al.*, 1999) and mid-Cretaceous bimodal volcanic rocks of the Rocky Ridge Formation (MacIntyre, 2001).

There is currently only one deposit in production in the project area: the Huckleberry porphyry Cu-Mo deposit at Tahtsa Lake, 90 km south of the town of Houston. Two other deposits are in the advanced stages of feasibility studies: the Davidson (a.k.a. Glacier Gulch or Yorke-Hardy) porphyry Mo deposit at Smithers and the Morrison porphyry Cu deposit at Babine Lake.

CONCLUSIONS

This project will help to stimulate mineral exploration by providing mineral explorationists with a comprehensive, up-to-date, all-inclusive GIS-compatible compilation of existing geoscience data in one of the most prospective areas of BC. The current database for this area is a mixture of digital and nondigital data from a wide range of projects that were done at different times and scales by different government agencies and exploration companies. The data from these projects need to be compiled, integrated and standardized into a format that can be used in a GIS. Building such a database will help explorationists identify new exploration targets and re-evaluate areas of known mineral occurrences using new geological and metallogenic models. Particular focus will be directed toward porphyry Mo and Eskay Creek - type deposits. In addition to providing a comprehensive standardized database, this project will also analyze the data and generate a list of potential target areas for consideration, thus assisting the exploration community in their evaluation of the potential for new discoveries.

REFERENCES

- Bassett, K.N. (1991): Preliminary results of the sedimentology of the Skeena Group in west-central British Columbia; *in* Current Research, Part A, *Geological Survey of Canada*, Paper 91-1A, pages 131–141.
- Bassett, K.N. and Kleinspehn, K.L. (1996): Mid-Cretaceous transtension in the Canadian Cordillera: evidence from the Rocky Ridge volcanics of the Skeena Group; *Tectonics*, Volume 15, pages 727–746.
- Carter, N.C. (1976): Regional setting of porphyry deposits in westcentral British Columbia; *in* Porphyry Deposits of the Canadian Cordillera, Sutherland-Brown, A., Editor, *Canadian Institute of Mining and Metallurgy*, Special Volume 15, pages 227–238
- Carter, N.C. (1981): Porphyry copper and molybdenum deposits, west-central British Columbia; *BC Ministry of Energy, Mines and Petroleum Resources*, Bulletin 64.
- Carter, N.C., Dirom, G.E. and Ogryzlo, P.L. (1995): Porphyry copper-gold deposits, Babine Lake area, west-central British

Columbia; in Porphyry Deposits of the Northwestern Cordillera of North America, Schroeter, T.G., Editor, *Canadian Institute of Mining, Metallurgy and Petroleum*, Special Volume 46, pages 247–255.

- Diakow, L.J., Webster, I.C.L., Richards, T.A. and Tipper, H.W. (1997): Geology of the Fawnie and Nechako Ranges, southern Nechako Plateau, central British Columbia (93F/2,3,6,7); *in* Interior Plateau Geoscience Project: Summary of Geological, Geochemical and Geophysical Studies, Diakow, L.J. and Newell, J.M., Editors, *BC Ministry of Energy, Mines and Petroleum Resources*, Paper 1997-2 and *Geological Survey of Canada*, Open File 3448, pages 7–30.
- Evenchick, C.A. (1999): Depositional and structural histories of the northern two-thirds of the Bowser Basin/Skeena Fold Belt, northern British Columbia: records of terrane interactions; *in* Terrane Paths 99, Circum-Pacific Terrane Conference, Abstracts and Program, Evenchick, C.A., Woodsworth, G.J. and Jongens, R., Editors, *Geological Survey of Canada – Geological Association of Canada*, pages 30–32.
- Grainger, N.C. and Anderson, R.G. (1999): Geology of the Eocene Ootsa Lake Group in northern Nechako River and southern Fort Fraser map area, central British Columbia; *in* Current Research 1999-A, *Geological Survey of Canada*, pages 139–148.
- Grainger, N.C., Villeneuve, M.E., Heaman, L.M. and Anderson, R.G. (2001): New U-Pb and Ar/Ar isotopic age constraints on the timing of Eocene magmatism, Fort Fraser and Nechako River Map areas, central British Columbia; *Canadian Journal of Earth Sciences*, volume 38, pages 679–696.
- MacIntyre, D.G. (1985): Geology and mineral deposits of the Tahtsa Lake district, west-central British Columbia; *BC Ministry of Energy, Mines and Petroleum Resources*, Bulletin 75.
- MacIntyre, D.G. (1998): Babine Porphyry District Project: bedrock geology of the Nakinilerak Lake map sheet (93M/8), British Columbia; in Geological Fieldwork 1997, BC Ministry of Energy, Mines and Petroleum Resources, Paper 1998-1, pages 2-1–2-18.
- MacIntyre, D.G. (2001a): Geological compilation of the Babine porphyry copper district; *BC Ministry of Energy, Mines and Petroleum Resources*, Open File Map 2001-3.
- MacIntyre, D.G. (2001b): The Mid-Cretaceous Rocky Ridge Formation — a new target for subaqueous hot-spring deposits (Eskay Creek – type) in central British Columbia; *in* Geological Fieldwork 2000, *BC Ministry of Energy, Mines and Petroleum Resources*, Paper 2001-1, pages 253–268.
- MacIntyre, D.G., Ash C. and Britton, J. (1994): Nass-Skeena (93/E, L, M; 94/D; 103/G, H, I, J, P; 104/A, B), *BC Ministry* of Energy, Mines and Petroleum Resources, Open File 1994-14.
- MacIntyre, D.G., Desjardins, P. and Tercier, P (1989): Jurassic stratigraphic relationships in the Babine and Telkwa ranges; in Geological Fieldwork 1988, BC Ministry of Energy, Mines and Petroleum Resources, Paper 1989-1, pages 195– 208.
- MacIntyre, D.G. and Villeneuve, M.E. (2001): Geochronology and tectonic setting of mid-Cretaceous to Eocene magmatism, Babine porphyry copper district, central British Columbia; *Canadian Journal of Earth Sciences*, Volume 38, pages 639–655.
- MacIntyre, D.G., Villeneuve, M.E. and Schiarizza, P. (2001): Timing and tectonic setting of Stikine Terrane magmatism, Babine-Takla lakes area, central British Columbia; *Canadian Journal of Earth Sciences*, Volume 38, pages 579–601.
- MacIntyre, D.G., Webster, I.C.L. and Bellefontaine, K. (1996a). Babine Porphyry District Project: bedrock geology of the Fulton Lake map area (NTS 93L16); *in* Geological Field-

work 1995, BC Ministry of Energy, Mines and Petroleum Resources, Paper 1996-1, pages 11–35.

- MacIntyre, D.G., Webster, I.C.L. and Bellefontaine, K. (1996b). Geology of the Fulton Lake map sheet (93L/16), *BC Ministry of Energy, Mines and Petroleum Resources*, Open File Map 1996-29.
- MacIntyre, D., Webster, I.C.L. and Desjardins, P. (1998): Bedrock geology of the Old Fort Mountain map area, north-central BC; *BC Ministry of Energy, Mines and Petroleum Resources*, Open File Map 1997-10.
- MacIntyre, D.G., Webster, I.C.L and Villeneuve, M. (1997). Babine Porphyry District Project: bedrock geology of the Old Fort Mountain area (93M/1), British Columbia; *in* Geological Fieldwork 1996, *BC Ministry of Energy, Mines and Petroleum Resources*, Paper 1997-1, pages 47–67.
- Massey, N.W.D. (1999): Volcanogenic massive sulphide deposits in British Columbia; *BC Ministry of Energy, Mines and Petroleum Resources*, Open File 1999-2.
- Massey, N.W.D., Alldrick, D.J. and Lefebure, D.V.L. (1999): Potential for subaqueous hot-spring (Eskay Creek) deposits in British Columbia; *BC Ministry of Energy, Mines and Petroleum Resources*, Open File 1999-14.
- Massey, N.W.D., MacIntyre, D.G. and Desjardins, P.J., (2003b): Digital geology map of British Columbia: tile NN9 north coast BC; *BC Ministry of Energy, Mines and Petroleum Resources*, GeoFile 2003-13, scale 1:250 000.
- Massey, N.W.D., MacIntyre, D.G. and Desjardins, P.J., (2003a): Digital geology map of British Columbia: tile NO9 northcentral BC; *BC Ministry of Energy, Mines and Petroleum Resources*, GeoFile 2003-18, scale 1:250 000.
- MINFILE (2005): MINFILE BC mineral deposits database; BC Ministry of Energy, Mines and Petroleum Resources, URL <http://www.em.gov.bc.ca/Mining/Geolsurv/Minfile/> [Nov 2005].
- Monger, J.W.H., Gabrielse, H. and Souther, J.A. (1972): Evolution of the Canadian Cordillera: a plate tectonic model; *American Journal of Science*, Volume 272, pages 577–602.
- Monger, J.W.H. and Nokleberg, W.J. (1996): Evolution of the northern North American Cordillera: generation, fragmen-

tation, displacement and accretion of successive North American plate-margin arcs; *in* Geology and Ore Deposits of the American Cordillera, Coyner, A.R. and Fahey, P.L., Editors, *Geological Society of Nevada*, Symposium Proceedings, Reno/Sparks, Nevada, April 1995, pages 1133–1152.

- Richards, T.A. (1980): Geology of the Hazelton map area (93M); Geological Survey of Canada, Open File 720.
- Richards, T.A. (1990). Geology of the Hazelton map area (93M); Geological Survey of Canada, Open File 2322.
- Schiarizza, P. and MacIntyre, D.G. (1999): Geology of the Babine Lake – Takla Lake area, central British Columbia; *in* Geological Fieldwork 1998, *BC Ministry of Energy, Mines and Petroleum Resources*, Paper 1999-1, pages 33–68.
- Struik, L.C., Schiarizza, P., Orchard, M.J., Cordey, F., Sano, H., MacIntyre, D.G., Lapierre, H. and Tardy, M. (2001): Imbricate architecture of the upper Paleozoic to Jurassic oceanic Cache Creek Terrane, central British Columbia; *Canadian Journal of Earth Sciences*, Volume 38, pages 495–514.
- Thorkelson, D.J., Mortensen, J.K., Marsden, H. and Taylor, R.P. (1995): Age and tectonic setting of Early Jurassic episodic volcanism along the northeastern margin of the Hazelton Trough, northern British Columbia; *in* Jurassic Magmatism and Tectonics of the North American Cordillera, Miller, D.M. and Busby, C., Editors, *Geological Society of America*, Special Paper 299, pages 83–94.
- Tipper, H.W. and Richards, T.A. (1976a): Jurassic stratigraphy and history of north-central British Columbia; *Geological Survey of Canada*, Bulletin 270, 73 pages.
- Tipper, H.W. and Richards, T.A. (1976b). Geology of the Smithers area; *Geological Survey of Canada*, Open File Map 351.
- Yorath, C.J. (1991): Upper Jurassic to Paleogene assemblages; Chapter 9 in Geology of the Cordilleran Orogen of Canada, Gabrielse, H. and Yorath, C.J., Editors, *Geological Survey of Canada*, Geology of Canada, no 4, pages 329–371 (also Geological Society of America, The Geology of North America, Volume G-2).